

Solar Resources Map Town Energy Plan 2017 Town of Andover, VT Adopted: 9/10/2018

Existing solar energy generation sites

Business, Institution or Municipality with a capacity of 150kW or more

Business, Institution or Municipality with a capacity of 15kW or less

Business, Institution or Municipality with a capacity of 15.1kW - 150KW

- Residential, Capacity of 150kW or more
- Residential, Capacity of 15kW or less

Residential, Capacity of over 15kW but less than

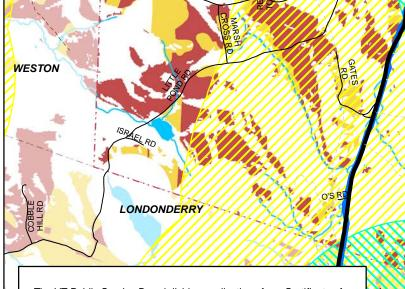
- Substation
- Electric Transmission Line
- Three Phase Electricity **Distribution Lines**
- River or Stream
- Within 1 mile of existing electricity transmission
- lines (SWCRPC 2016)
- Area within 1 mile of existing three phase
- electricity distribution lines
- Lake or Pond
- State Highway
- Class 2 and 3 Town
- Class 4 Town Highway

Forest Road, Legal Trail, or **Private Road**

Town Boundary

CHESTER

Data sources: Solar Facilities (VT Energy Dashboard. Sites listed on Atlas on 02/03/2017), Prime and Secondary Solar Potential (VCGI 2017) (No additional Regional or Town Constraints), Substations (BCRC 2015 and SWCRPC 2016), Three Phase Electricity Lines (BCRC 2015) with buffers (SWCRPC 2017), Transmission Lines (RPC 2016) with buffers (SWCRPC 2016), Waterbodies (VHD 2008), Roads (VTrans 2016), Town Ν Boundary (VCGI 2012). VT State Plane, Meters, NAD 83 0.5 0 1 Miles



The VT Public Service Board divides applications for a Certificate of Public Good by net metering system capacity: 15kW or less, over 15kW but less than 150kW, and 150kW or more.

Solar potential for ground-mounted systems was calculated to consider the following conditions: slope direction, slope steepness, and radiation values from ESRI solar analyst. For more info see http://vcgi.vermont.gov/opendata/act174

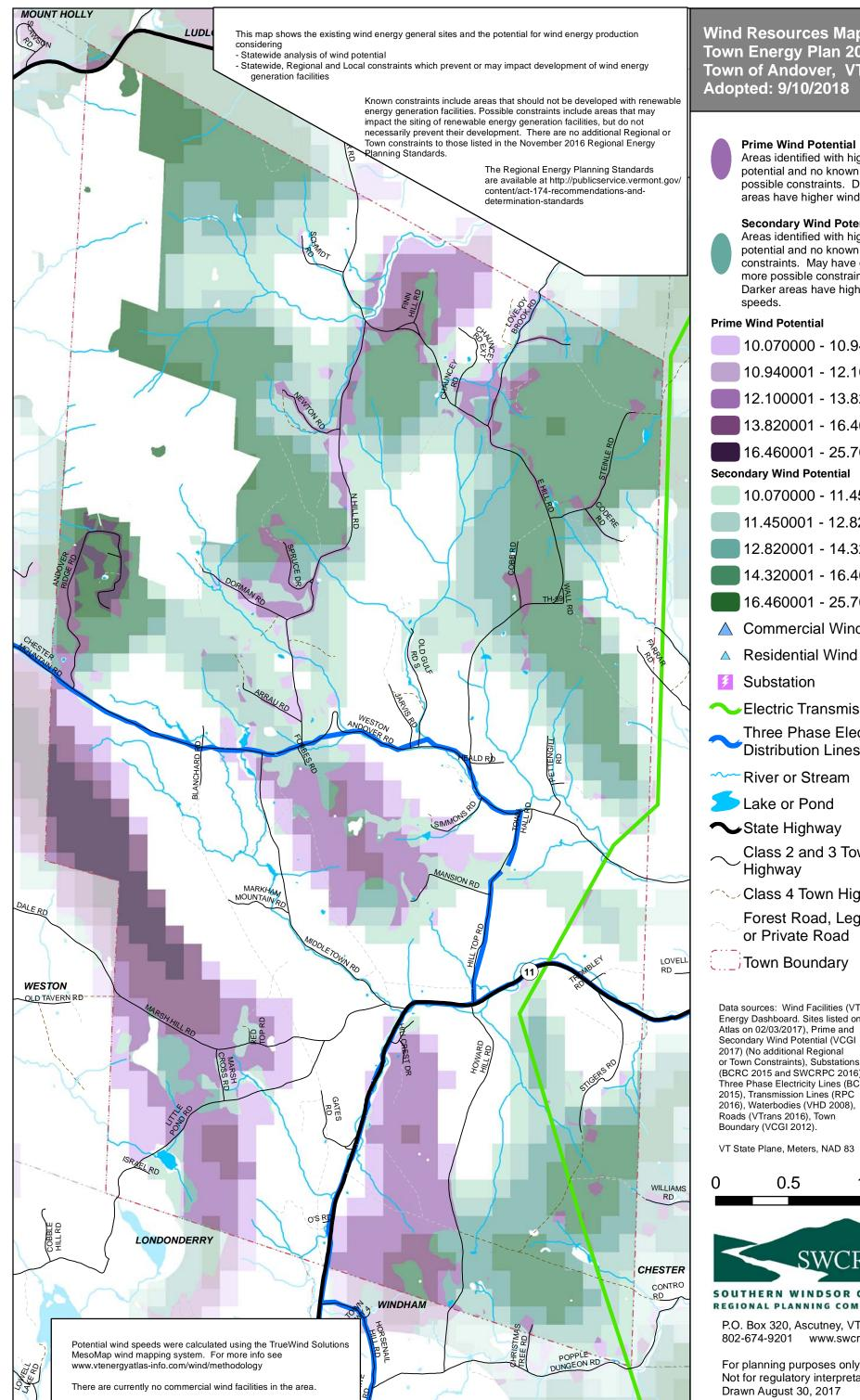




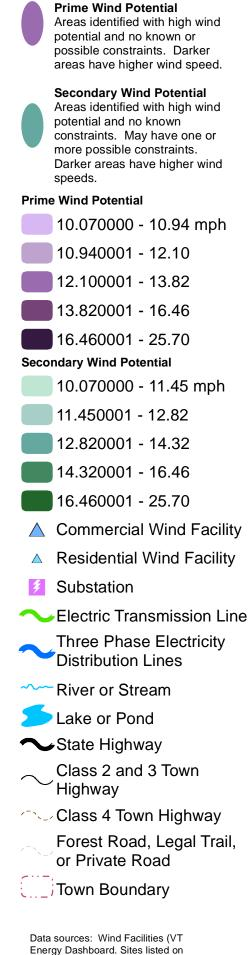
SOUTHERN WINDSOR COUNTY **REGIONAL PLANNING COMMISSION**

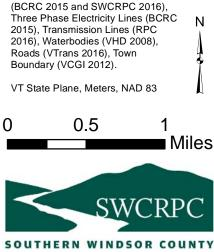
P.O. Box 320, Ascutney, VT 05030 802-674-9201 www.swcrpc.org

For planning purposes only Not for regulatory interpretation Drawn August 30, 2017



Wind Resources Map **Town Energy Plan 2017** Town of Andover, VT Adopted: 9/10/2018





REGIONAL PLANNING COMMISSION

P.O. Box 320, Ascutney, VT 05030 802-674-9201 www.swcrpc.org

For planning purposes only Not for regulatory interpretation Drawn August 30, 2017